

Habitat Characterization and Population Density of Brown Spider Monkeys (Ateles hybridus) in Magdalena Valley, Colombia

Authors: Aldana, Ana María, Beltrán, Marta, Torres-Neira, Johanna, and Stevenson, Pablo R.

Source: Neotropical Primates, 15(2): 46-50

Published By: Conservation International

URL: https://doi.org/10.1896/044.015.0203

BioOne Complete (complete.BioOne.org) is a full-text database of 200 subscribed and open-access titles in the biological, ecological, and environmental sciences published by nonprofit societies, associations, museums, institutions, and presses.

Your use of this PDF, the BioOne Complete website, and all posted and associated content indicates your acceptance of BioOne's Terms of Use, available at www.bioone.org/terms-of-use.

Usage of BioOne Complete content is strictly limited to personal, educational, and non - commercial use. Commercial inquiries or rights and permissions requests should be directed to the individual publisher as copyright holder.

BioOne sees sustainable scholarly publishing as an inherently collaborative enterprise connecting authors, nonprofit publishers, academic institutions, research libraries, and research funders in the common goal of maximizing access to critical research.

SHORT ARTICLES

HABITAT CHARACTERIZATION AND POPULATION DENSITY OF BROWN SPIDER MONKEYS (ATELES HYBRIDUS) IN MAGDALENA VALLEY, COLOMBIA

Ana María Aldana Marta Beltrán Johanna Torres-Neira Pablo R. Stevenson

Introduction

The spider monkey Ateles hybridus, one of the most threatened primate species in the Neotropics is restricted to Colombia and Venezuela (Defler, 2004). There are two sub-species present in Colombia: A. hybridus hybridus and A. hybridus brunneus (Froehlich et al., 1991 in Defler, 2004). The geographical range of the species includes the northwest region of the country, along the Magdalena River from the southern region of La Guajira to the northeast of the department of Boyacá (Defler, 2004). Populations of Ateles hybridus still exist in several Colombian departments (Magdalena, Cesár, Norte de Santander, Arauca, Santander, Bolívar, Antioquia and Caldas). Due to its limited distribution range, high hunting pressure, low birth rates and the accelerated transformation of its habitat, the species is now considered Critically Endangered (CR A3cd) and faces the highest risk of extinction in Colombia (Pinzón, 1998; IUCN, 2008; Defler and Rodriguez, 2003). Few conservation actions have focused on A. hybridus subspecies. In the 1970's, there was an initiative to create a protected area at the Serranía San Lucas, where A. hybridus brunneus occurs, but the plan has not been realized (Defler, 2004).

Studies and conservation programs for Ateles hybridus in Colombia are scarce (Defler, 2004). There are two published studies that include general ecological information on the populations in the state of Bolivar (Bernstein et al., 1976; Green, 1978). Additionally, there are reports of the species from Venezuela (Mondolfi and Eisenberg, 1979 in Defler, 2004). However, there is much less information available for A. hybridus than for other spider monkey species (Defler, 2004). The main aims of the present study were to estimate the population density of brown spider monkeys (Ateles hybridus hybridus) at El Paujil Bird Reserve, Magdalena Valley (Colombia) and to compare the abundance of the monkeys across forests with different characteristics in the area. According to Stevenson (2001) the abundance of primate communities inside protected Neotropical forests is positively related to fruit production. For this reason we predicted higher population densities for forests with abundant fruit production. In addition, we examined the effect of different levels of logging and hunting pressure, which are known to impact the population density of large Neotropical primates (Peres and

Palacios, 2007). Other projects within the study zone are being developed, focusing on the behavioral and ecological aspects of the species (A. Link pers. comm.), as well as conservation actions and educational campaigns.

Methods

The research was focused on the *A. hybridus hybridus* populations existing at El Paujil Bird Reserve (owned by Fundación ProAves) located at the Serranía de Las Quinchas in Santander and Boyacá departments (74° 11' W, 5° 56' N: 200 – 1700 m a.s.l.). The nearest weather station is located in the municipality of Otanche (74° 11' W, 5° 40' N: 1070 m a.s.l.), where the median temperature is 27.8°C. Precipitation is bimodal showing peaks in April-May and September-November; the total annual precipitation is 2,070 mm. Relative humidity ranges from 85% to 89% (Balcázar-Vargas *et al.*, 2000). Annual rainfall during 2007 was 3,285 mm (A. Link, pers. comm.)

Forest characterization

Four different forest types were studied: forest with a moderate level of selective logging (logged forest), forest on flood plains, young secondary forest (secondary forest), and forest with less logging pressure (undisturbed forest). Three of these forest types were present inside the reserve: logged forest, forest on flood plains, and secondary forest. Undisturbed forest was not found inside the reserve, but was studied on the property of Mr. Norberto Vargas, 8 km away from the reserve. The logged forest had been exploited for wood in the past, contrary to the undisturbed forest, which had been logged for fewer species and to a lesser extent. The flood plains were not very extensive, existing only at the bank of the Ermitaño River (< 50 m wide), and flooding occurred only for a few days during the rainy seasons; for this reason we did not establish vegetation plots in this forest type. To determine forest composition, we completed five 1-ha vegetation plots, taking into account the proportional area of each forest type found. In every hectare we marked and identified all trees and lianas with DBH (Diameter at Breast Height) greater or equal to 5 cm, following the methodology used in Stevenson et al. (2004). The identification of each plant was made with the aid of binoculars. In the cases where identification was not possible, we collected botanical samples for later identification. The vouchers were placed at the Universidad de Los Andes Herbarium (ANDES) and the National Herbarium (COL). For each 1-ha plot we calculated species richness, number of species per stem and the Fisher's diversity index.

Resource availability

Following the methodology proposed by Stevenson (2004), we carried out biweekly phenological transects to estimate fruit production of endozoochorous species. Transects were placed according to the proportion of each forest type inside the reserve. The distances covered for each forest type were: 8.9 km for logged forests, 1 km for secondary

forests and 0.8 km for flood plains. We estimated the crop as the total number of fruits produced by each tree present along the transects. To decrease the variance resulting from visual estimates made by different observers, we quantified fruit crop as the mean value of log-scale categories (i.e. 1-10, 10-100, 100-1000, and so on: Janson and Chapman, 1999). To obtain the production in terms of biomass for each individual, we estimated the average weight of each species, drying and weighing a minimum of 5 fruits. The total production was estimated as the total production of all individuals in an area determined from the length and effective width of the transects, which depends on the size of the trees (Stevenson, 2004). The undisturbed forest was not included because is located far from El Paujil Bird Reserve. However, in order to make comparisons within forests, we calculated the basal area of the endozoochorous species for all plots, using only individuals with DBH greater than 10 cm. In general, the basal area of fruiting trees is positively correlated with fruit production (Chapman et al., 1994; Stevenson et al., 1998).

Population density of Ateles hybridus and other primates We used linear transects to estimate the population density of all diurnal primates in each forest type. We collected information once a month, recording the species, number of individuals, and perpendicular distance to the transect. The length of the transects was 6.0 km for the undisturbed forest, 9.9 km for the logged forest, 2.1 km for the flood plains and 1.1 km for the secondary forest. Data were analyzed for each species using the King estimator (Leopold 1933):

d = n / 2La

Where *n* is the number of individuals observed on each transect, *L* is the length of the transect, and *a* is the average perpendicular distance of the individuals to the trail. To determine differences in *A. hybridus* density between forests we performed a Kruskal-Wallis non-parametric test using Statistix 8.0.

Results

Forest type characterization

The diversity indexes calculated for each vegetation plot are shown in Table 1. We observed that the diversity indexes

calculated for undisturbed forest were very similar to indexes calculated for the logged forest, while the diversity indexes for the secondary forest were notably lower than for the other forests.

Resource availability

We found relatively low production for the flood plains (38 kg/ha ± 2.3SD) and secondary forest (286 kg/ha ± 12.3 SD), while the logged forests showed higher production (501 kg/ha ± 9.4SD). The production in the flood plains was relatively constant through the sampling period, showing variation between the biweekly periods every month (Fig. 1a). Fruit production in the secondary forest showed a peak in April caused by the fructification of a single individual of *Inga alba*, a non-characteristic species of this forest type (Fig. 1b). For the logged forest, production showed a fructification peak during April-June, which matches with the first rainy season at the study site (Fig. 1c). We found significant differences of resource availability among forest types according to the disturbance level. The comparison based on the basal area of endozoochorous species (Table 1) suggests that fruit productivity should be higher in the undisturbed forest than in the logged forest, because it holds a higher basal area of endozoochorous species.

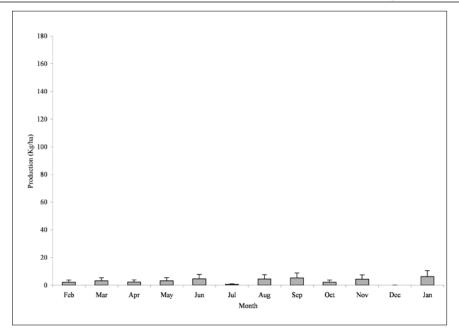
Population density of Ateles hybridus and other primates We did not observe Ateles hybridus in secondary forest or in flood plains during the study (Table 2). In contrast, we found a high density of spider monkeys in the undisturbed and logged forests. Density was similar between these two types of forests (n= 24, F= 0.08, p= 0.77). A similar situation was found for Alouatta seniculus; the highest density of howlers were in the logged forest, and they were also present in the undisturbed forest, but not in the other forests. On the other hand, the highest density of Cebus albifrons was in the secondary forest, where there no other primate species were observed.

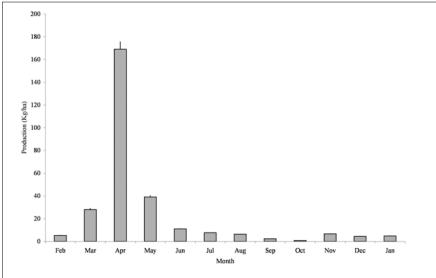
Discussion

We found differences among forest types in diversity, fruit production and basal area of endozoochorous species, which are associated with structural and floristic composition (Aldana *et al.* in prep.). According to our predictions, the forest types with high fruit production showed the highest population densities of *Ateles hybridus*. How-

Table 1. Diversity indices and basal area of endozoochorous plant species from each 1-ha vegetation plot in 3 different forest types at the study area (values in parenthesis correspond to plants > or = 10 cm DBH).

Forest type	No. Species	No. Individuals	Spp/Stem	Fisher's Alpha	Basal Area Endozoochorous (m²)
Secondary	45 (20)	471 (83)	0.096 (0.241)	12.3 (8.4)	1.1
Logged	225 (148)	1070 (499)	0.210 (0.297)	86.8 (71.3)	21.0
	194 (141)	1000 (544)	0.194 (0.259)	71.8 (61.8)	19.7
Undisturbed	243 (169)	1048 (527)	0.232 (0.321)	99.2 (86.1)	30.7
	213 (155)	924 (446)	0.231 (0.348)	86.9 (84.3)	36.3





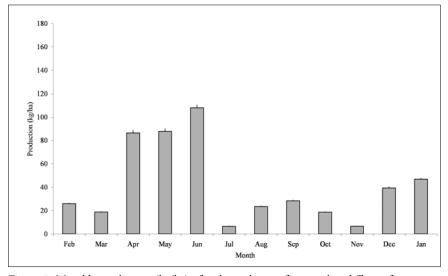


Figure 1. Monthly production (kg/ha) of endozoochorous fruits within different forest types found at El Paujíl Bird Reserve, for the period of time sampled: February 2006 – January 2007. a) Production in the secondary forest. b) Production in the flood plains. c) Production in the logged forest.

Table 2. Density of *A. hybridus* and other diurnal primate species in different forest types at El Paujíl Bird Reserve and nearby forests. n/a = non/applicable in the cases where the observations were zero for all months and the standard deviation could not be calculated.

Forest type	Species	Ind/km ²	Stand. Dev.
	Ateles hybridus	29	25
Undisturbed	Alouatta seniculus	3	9
	Cebus albifrons	34	65
	Ateles hybridus	38	43
Logged	Alouatta seniculus	10	11
	Cebus albifrons	83	114
	Ateles hybridus	0	n/a
Secondary	Alouatta seniculus	0	n/a
	Cebus albifrons	136	278
	Ateles hybridus	0	n/a
Flood plains	Alouatta seniculus	0	n/a
	Cebus albifrons	7	23

ever, there was little difference between density estimates in the logged and undisturbed forest. This unexpected result may be caused by several factors. It is possible that natural resources exploitation, in particular hunting pressure, could have had a high impact. The logged forest is located inside El Paujil reserve and currently provides protection to the primates and their habitat. In contrast, the undisturbed forest is outside the reserve, where human activities are not controlled and, besides the difficulty to access the area, there is no particular protection for the primates. Occasionally, during our fieldwork, we detected hunting sites in the undisturbed forest; hunting may reduce the population density, as well as the probability of detection and the foraging preference in the zone. Another possible explanation is that the logged forest is fragmented, with reduced forest area available, so the high density in the reserve may be explained by the effect of population concentration. Although it is difficult for these primates to move between fragments, there are some observations of individuals crossing between two fragments using the highest trees above roads (A. Link, pers. comm.). Furthermore, the group found on this fragment has approximately 24 individuals with 4 females carrying infants (A. Link, pers. com.); this indicates that the population contains a high proportion of young individuals, characteristic of growing populations, and suggests that the conditions in which these primates are found are adequate to sustain the population over the short term. In a preliminary evaluation of the Ateles hybridus diet at El Paujil, Diaz-Cubillos (2007) found that the group uses the fragment of logged forest, preferring areas with high canopy and high plant diversity. This explains why we did not find these primates inside the secondary forest or the flood plains, since these areas have lower canopy and are not very productive or diverse.

Conclusions and recommendations

Even though the undisturbed forest offers a higher quantity and diversity of endozoochorous plant species, the Ateles hybridus groups of the study area at the Serranía de Las Quinchas have similarly high population densities in undisturbed forests and logged forests, because the later are protected from hunting activities. In areas with past total deforestation, such as the secondary forests, we did not find A. hybridus groups. This suggests that, in contrast to selective logging, clear-cutting forests has long term negative consequences for this species. This study indicates that logged forest fragments in El Paujil Bird Reserve are still in adequate condition to carry healthy populations of primate species such as A. hybridus, A. seniculus, and C. albifrons. Accordingly, the results of this study suggest that a population of A. hybridus requires relative mature forest with high canopy levels. We recommend the expansion of the protected areas where the species can still be found in order to decrease fragmentation, increase connectivity within fragments, and assure a minimum area where the A. hybridus populations could have enough space to sustain healthy populations. We also recommend continued improvement and implementation of educational activities with children, and the development of activities with adults to raise awareness at all levels in the local communities. Aims should include the reduction of hunting activities outside of protected areas to guarantee the conservation of the species in the region.

Acknowledgments

This research was possible thanks to the grants from Primate Conservation Inc. and Margot Marsh Biodiversity Foundation, the financial and logistical support from Woolly Monkey Foundation, Universidad de Los Andes, Fundación ProAves Colombia, and Fundación Shambala. We would like to thank Brent White for all his support and Tomas Defler for his interest in the conservation of *Ateles hybridus* and helpful comments on the project proposal. Special thanks to Elkin Luis Rodriguez for the data on census from the undisturbed forests and Oscar Baena for his help in gathering some phenological data at El Paujil.

Ana María Aldana, Marta Beltrán, Johanna Torres-Neira and Pablo R. Stevenson, Centro de Investigaciones Ecológicas La Macarena (CIEM), Departamento de Ciencias Biológicas, Universidad de Los Andes. Cr. 1 No. 18a-10, Bogotá D. C., Colombia.

References

Balcázar-Vargas, M. P., Rangel-Churio, O. J. and Linares-C., E. L. 2000. Diversidad florística de la Serranía de Las Quinchas, Magdalena Medio, Colombia. *Caldasia* 22(2): 191–224.

- Berstein, I. S., Balcaen, P., Dresdale, L., Gouzoules, H., Kavanagh, M., Patterson, T. and Newman-Warner, P. 1976. Differential effects of forest degradation on primate populations. *Primates* 17: 401–411.
- Chapman, C. A., Wrangham, R. and Chapman, L. J. 1994. Indexes of habitat-wide fruit abundance in tropical forests. *Biotropica* 26: 160–171.
- Defler, T. R. 2004. *Primates of Colombia*. Conservation International Tropical Field Guide Series. Bogotá: Conservación Internacional.
- Defler, T. R. and Rodríguez, J. V. 2003. *Ateles hybridus ssp. hybridus*. In: 2003 IUCN Red List of Threatened Species.
- Díaz Cubillos, L. D. 2007. Caracterización de la dieta de un grupo de choibos *Ateles hybridus hybridus* (Atelidae-primate) y evaluación de la diversidad florística de un fragmento de bosque en la Serranía de las Quinchas (Boyacá Colombia). Undergraduate Thesis. Universidad del Tolima, Ibagué, Colombia.
- Green, K. M. 1978. Primate censusing in northern Colombia: A comparison of two techniques. *Primates* 19: 537–550.
- IUCN, 2008. The IUCN Red List of Threatened Species. http://www.iucnredlist.org/details/39961.
- Janson, CH., and Chapman, C. A. 1999. Resources as determinants of primate community structure. In: Primate Communities, Fleagle, J., Janson, C. and Reed, K. (eds.), pp. 237–267. Cambridge, England: Cambridge Univ. Press.
- Leopold, A. 1933. *Game management*. New York: Charles Scribner's Sons.
- Peres, C. A. and Palacios, E. 2007. Basin-wide effects of game harvest on vertebrate population densities in Amazonian forests: implications for animal-mediated seed dispersal. *Biotropica* 39 (3): 304–315.
- Pinzón, O. Y. 1998. Manejo Silvicultural de vivero, plantación y bosque natural en predios de La Reforestadota Bosques del Futuro S.A. ubicados en los municipios de Puerto Boyacá y Cimitarra (Santander). Undergraduate Thesis. Universidad Distrital de Colombia. Bogotá, Colombia.
- Stevenson, P. R., Quiñones, M. J. and Ahumada, J. A. 1998. Effects of fruit patch availability on feeding subgroup size and spacing patterns in four primate species, at Tinigua National Park, Colombia. *Int. J. Primatol.* 19(2): 313–324.
- Stevenson, P. R. 2001. The relationship between fruit production and primate abundance in Neotropical communities. *Biol. J. Linnean. Soc.* 72: 161–178.
- Stevenson, P. R. 2004. Patrones fenológicos de vegetación leñosa en el Parque Tinigua, Colombia: comparaciones metodológicas con énfasis en la producción de frutos. *Caldasia* 26(1): 125–150.
- Stevenson, P. R. and Quiñones, M. J. 2004. Sampling methods used to quantify activity patterns and diet: A comparative example using woolly monkeys (*Lagothrix lagothricha*). Field Studies of Fauna and Flora La Macarena, Colombia 14: 21–28.

Primatas da rppn Gargaú, Paraíba, Brasil

Marcos de Souza Fialho Gregório Fernandes Gonçalves

Introdução

A comunidade de primatas da Floresta Atlântica, um hotspot para a conservação biológica (Myers et al., 2000), é composta por pelo menos 21 táxons e, em certas regiões, até seis espécies podem conviver de forma simpátrica. Contudo, este bioma já perdeu mais de 93% de sua cobertura florestal original (Fundação SOS Mata Atlântica e INPE, 2002). Na área compreendida pela Zona da Mata dos estados de Alagoas, Pernambuco, Paraíba e Rio Grande do Norte, a biorregião Pernambucana (Galindo-Leal e Câmara, 2005) ou Centro de Endemismo Pernambuco (Silva e Casteleti, 2005), os remanescentes florestais não chegam a 5% de sua extensão original, pulverizados em uma matriz de canaviais (Coimbra-Filho e Câmara, 1996; Silva e Casteleti, 2005).

Nesta paisagem altamente fragmentada do Centro de Endemismo Pernambuco são encontradas três espécies de primatas, o sagui-de-tufos-brancos Callithrix jacchus (Linnaeus, 1758), o guariba-de-mãos-ruivas Alouatta belzebul (Linnaeus, 1766) e o macaco-prego-galego Cebus flavius (Schreber, 1774). Callithrix jacchus é uma espécie relativamente comum, ocorrendo também na região da Caatinga. Apesar de A. belzebul apresentar uma população disjunta na Amazônia oriental em razoável estado de conservação, a situação de suas populações remanescentes na Floresta Atlântica nordestina é crítica (Oliveira e Oliveira, Cebus flavius foi redescoberto em 2006 como táxon válido (Oliveira e Langguth, 2006). Segundo estes autores, a espécie ocorreria na Floresta Atlântica nordestina ao norte do rio São Francisco. Estudos em andamento apontam que as populações atuais de C. flavius na natureza não ultrapassam duas dezenas (Ferreira et al., 2007), o que sugere uma situação de altíssima vulnerabilidade. A espécie já é listada como Criticamente Ameaçada pela IUCN (2008).

O processo de fragmentação florestal pode afetar a viabilidade de populações selvagens de diversos modos, tais como o incremento da endogamia e a consequente susceptibilidade a doenças (Frankham et al., 2002). Por sua vez, os primatas podem responder à fragmentação alterando seu padrão de atividades, sua dieta e sua área de uso entre outros (Marsh, 2003). Populações remanescentes de primatas mais generalistas, como algumas espécies de Alouatta, Cebus e Callithrix (Crockett, 1998; Chiarello, 2003), são capazes de suportar o efeito de borda e se deslocar e/ou se alimentar de recursos do entorno dos fragmentos (pastagens e plantios, por exemplo). Assim, estas populações têm maiores probabilidades de sobreviver ao processo de fragmentação e isolamento e podem dispersar e colonizar outros fragmentos. Esta flexibilidade adaptativa, no entanto, não representa uma garantia de